#### Valley Freeways.com/loop303south Meeting locations and project schedule available at

PERMIT NO. 1841 PHOENIX, AZ **UIS, POSTAGE PAID DAADNATS** PRESORTED

#### 70028 IA ,xin9od9 A811 GM , 9unevA dt71 .2 802 c/o Valley Community Outreach Team



Î

### Your Input is Important! All comments must be submitted by February 17, 2012. be completed online at valleyfreeways.com/Loop303South \_\_\_\_ Email: \_\_\_\_\_ opa County (Unincorporated) 🛛 Tribal Community 🗌 Other State Zip\_ Provide comments on the proposed nents on the proposed dor alternatives. Gila River Crossings.\_\_ Somewhat Important Neutral Less Important Not Important $\Box$ $\Box$ $\Box$ $\Box$ $\Box$ $\square$ П $\square$ $\square$ $\Box$ $\Box$ $\square$ $\square$ @ArizonaDOT 🕒 facebook.com/AZDOT 📑 adotblog.blogspot.com 🕒 Contact Mail: c/o Jennifer Grentz • 1655 W. Jackson St. • Mail Drop 126F • Phoenix, AZ 85007 Email: jgrentz@azdot.gov • Phone: 602.510.9840

Please Print	Survey may also
Name:	
Community: Buckeye Good	dyear 🗌 Maricc
Address:	
City	
Provide comments on the Loop 303 study area	Provide comm Loop 303 corrio
Please rate the following items by importance.	/ery Important S
Proximity to a high-capacity transportation facitility (i.e., freeway, parkway)	
Minimizing traffic noise	
Quick and easy access to the Phoenix-Metro area	
Preserving cultural resources	
Minimizing impacts to properties	
Maintaining current views	
Retaining neighborhood character (look and feel of residential areas)	
Air quality	
Subscribe me to the West Valle	y e-newsletter



# Loop 303 Study from SR30 to 303 Hassayampa Freeway

# Your Input is Important!

)Participate Online January 3 - February 17 ValleyFreeways.com/loop303south

# **2** Visit us in Person

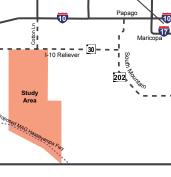
Tuesday, Jan. 17 from 6 – 8 p.m.

Estrella Mountain Ranch Starpointe Club

 Rainbow Valley Elementary School Saturday, Jan. 28 from 10 a.m. – 12 noon

Estrella Mountain Ranch Marketplace

- Buckeye Valley Fire Station #326



3ob Menr

**FIRST-CLASS** POSTAGE REQUIRED

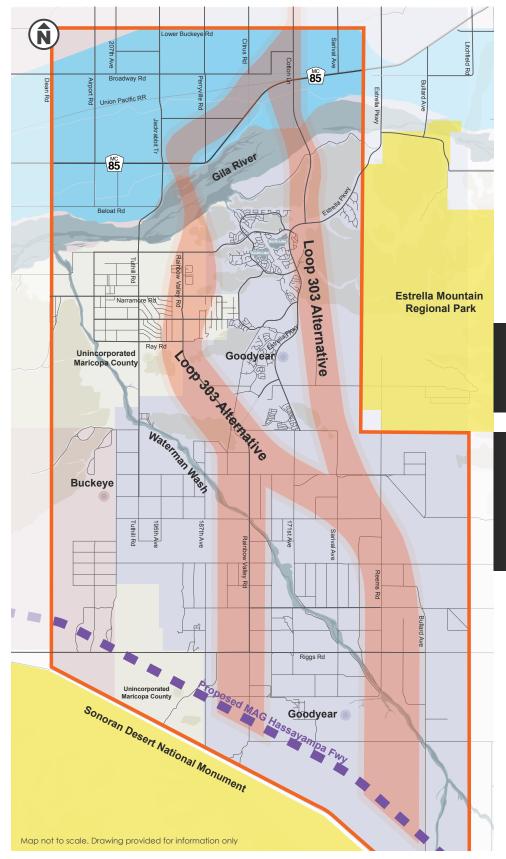
### ADOT

c/o Jennifer Grentz 1655 W. Jackson St. Mail Drop 126F Phoenix, AZ 85007

ValleyFreeways.com/loop303south

# 303

# Loop 303 Study from SR30 to the proposed Hassayampa Freeway.



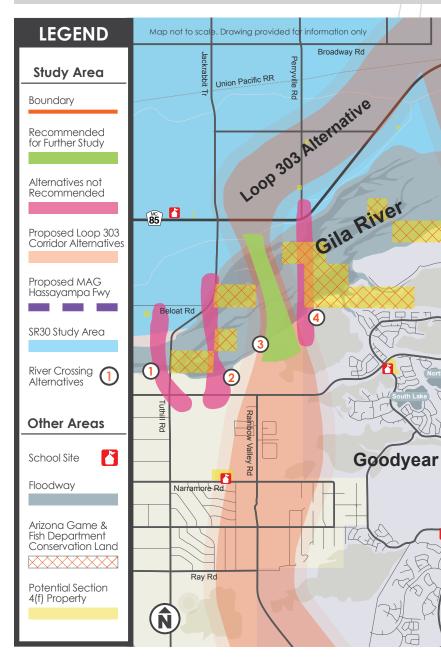
ADOT and the Federal Highway Administration are conducting a feasibility study and environmental overview to identify and evaluate possible alternative corridors for the future extension of Loop 303 between the proposed State Route 30 and Hassayampa freeways.

The purpose of the study is to identify the most feasible Loop 303 transportation corridor.

The proposed Loop 303 transportation corridor could be located within the City of Goodyear and unincorporated sections of Maricopa County.

The proposed Loop 303 extension may include four travel lanes, a high occupancy vehicle (HOV) lane in each direction and a new Gila River crossing. The Loop 303 corridor may ultimately connect to MAG's proposed Hassayampa Freeway. After a preliminary Gila River crossing alternative is identified based on agency and public input for this study, further detailed engineering and environmental studies will occur.

# Proposed River Crossing/Corridor Alternatives



An initial analysis identified five possible river crossing alternatives for the Loop 303 from west of Tuthill Road bridge to Cotton Lane.

Based on a preliminary review of aerial photography, current land uses, topography, and an inventory of engineering and environmental constraints, three of the river crossings are not recommended for further study - Alternatives 1, 2, and 4.

### Two proposed alternatives.

Alternative 3 (Perryville Road/Rainbow Valley Road) and Alternative 5 (Cotton Lane) have been recommended for additional detailed study.

Loop 303 Study

85/

5

Loop

303 Alter

native

Alternative 1 is not recommended for further study as it would encroach upon highquality wildlife habitat and result in longer travel distances.

Alternatives 2 and 4 are not recommended for further study due to direct impacts to waterfowl conservation lands, which are managed by the Arizona Game and Fish Department.

Alternative 3 would potentially cross the Gila River midway between Jackrabbit Trail and Perryville Road. South of the Gila River crossing, this alternative would follow near Rainbow Valley Road and connect to the proposed Hassayampa Freeway.

Alternative 5 would potentially cross the Gila River near the Cotton Lane Bridge. It would then pass east of currently developed areas in the Estrella Mountain Ranch community, continue south and connect to the proposed Hassayampa Freeway.